MARITIME HOMELAND THREAT ANALYSIS DIVISION -MARITIME INTELLIGENCE ASSESSEMENT 27 July 2010 - CG-TERR-004-10

(U) DISCUSSION

- (U) On 11 July 2010 the first version of AQAPs English-language Inspire Magazine became available on multiple extremist Web sites and forums. A The document is 67 pages long and includes articles on bomb making, what to expect in jihad, as well as a variety of articles and interviews with prominent extremist members including Osama Bin Laden, Ayman al-Zawahiri, and Anwar al-Awlaki. Despite the variety of topics discussed, the inaugural version of the magazine makes only five references to the maritime domain that indicate knowledge of both significant maritime current events as well as the importance of strategic maritime straits in the region to the US economy.
 - (U) In an interview of Shaykh Abu Basir, the head of AQAP, he references the strategic importance of the
 Arabian Peninsula and asks for Allah to continue to grant them "effective operations against the
 transgressing Americans." Furthermore, Abu Basir stated, "Because of the greed of the Americans,
 they have vital interests in the Arabian Peninsula. The passage ways of commerce pass through its
 waters and oil is stolen from it. So this place is a vein of life for the Americans."
 - (U) A short news flash section mentions the BP oil spill in the Gulf Coast. The news flash specifically
 cites the financial losses incurred by BP as well as the inability to contain the leak.
 - (U) The magazine makes two references to the Israeli response to the Gaza aid flotilla and the violent actions of Israeli forces aboard the vessel.
 - (U) The magazine calls for Muslims to "expel the polytheists from the Arabian Peninsula, by killing all of
 the crusaders working in embassies or otherwise, and to declare war against the crusaders in the land of
 the Prophet Muhammad-peace be upon him-on the ground, sea, and air."
- (U) Although only a minimal maritime nexus exists, the release of Inspire Magazine could effectively reach a new audience and prompt homegrown extremists to conduct attacks in the United States; such attacks may potentially include maritime targets. The use of well-written English in addition to quality structure and graphic designs will likely resonate with Westerners who previously were not able to access these types of documents. Furthermore, the involvement of Anwar al-Awlaki lends credibility to the magazine as well as features an American citizen to whom new (or potentially new) recruits could relate.
- (U#FOUO) In addition to reaching an expanded audience, several of the magazine's articles suggest AQAP may "lower the bar" for attacks and increase support for acts similar to the Fort Hood shooting. The magazine urges Western Muslims to strike fear in Americans and make them question the government's ability to provide protection.
 - (U) Abu Basir advises Muslims in the West that there are many forms of attack outside the AQAP modus
 operandi that can be deemed a success. "A man with his knife, a man with his gun.....by burning down
 forests and buildings, or by running over them with your cars and trucks."

UNCLASSIFIED//FOR OFFICIAL USE ONLY

^A (U) The magazine was first posted on 30 June 2010 by the Al-Malahim Establishment for Media Production; however, the version posted had been corrupted by a virus and subsequently removed or users were advised not to download the copy. The source of the virus is unknown.

UNCLASSIFIED SECRET/NOFORN



Commandant's Intelligence Highlights U.S. Coast Guard Intelligence Coordination Center




01 June 2010

(U) ISRAEL - FLOTILLA INCIDENT:

(U) PIR: 3.3 Geo-Strategic Developments. Coast Guard intelligence components monitor threats to US interests from governmental collapse or regional instability including effects of international naval incidents.

(U) Israeli police questioned, on 01 June, hundreds of international activists arrested aboard Turkish-backed aid ships bound for Gaza in a naval operation that left nine people dead and sparked international outcry. The UN Security Council met in an emergency session to discuss Israel's storming of the flotilla, with most members of the 15 nation body calling for a thorough investigation. "This is tantamount to banditry and piracy," Turkish Foreign Minister Ahmet Davutoglu told the council. "It is murder conducted by a state." Most of those who died in the incident were Turks, according to a senior Israeli officer. Some 700 activists were being held in and around Israeli's port of Ashod. Israeli Internal Security Minister Yitzhak Aharonovich said most detainees would be free to go once they had undergone a process of checks and interrogations lasting about an hour. Exceptions would be those suspected of involvement in violence. They would face prosecution, the minister said (Source: Reuters, Israeli Faces Questions as it Grills Gaza Activists, 31 May 10).






(U) This brief was produced by the Intelligence Coordination Center for the Commandant and senior service executives. Questions regarding this product may be addressed to the ICC Commandant's Intelligence Plot Indications and Warning Watch at 202-372-2842 or 202-372-2387.

DRV FM: Multiple Sources
DECL ON: 25X1-Human

UNCLASSIFIED



USCE Intelligence Highlights

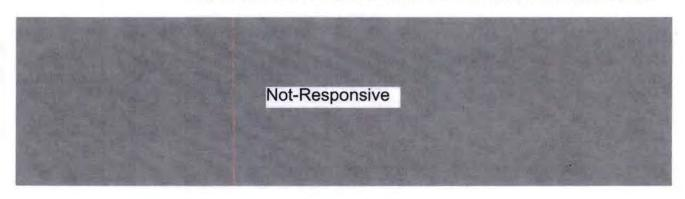


(U) Lebanon: Ship will not Head for Gaza

PIR: 10.1 Worldwide Event Tracking (U)

(U) According to open press reporting, a ship carrying female activists and aid will no longer head to Gaza via Cyprus from Lebanon after Cyprus announced it would not allow the vessel to sail from its ports. Female activists had planned to take aid to Palestinians in Gaza aboard their vessel, the M/V MARIAM, which was due to set sail from Lebanon's northern port of Tripoli for Cyprus on 22 August. Israel has warned Gaza that it will not allow ships to reach Gaza, controlled by the militant Palestinian group Hamas since 2007. Cypriot police stated the arrival and departure of ships to or from Gaza through Cyprus ports was prohibited, prompting the Lebanese transport minister to revoke permission for the ship to sail there. Spokesperson for the MARIAM, Rima Farah, stated the trip was not canceled indefinitely, but that "it was stalled because we face a reality which imposes that." Lebanon does not authorize ships to sail directly to Gaza because it is in a formal state of war with Israel, which controls Gaza waters. Cyprus was used as a launch pad for activists to reach Gaza by sea from 2008 until mid-2009. Authorities issued a ban last year, citing the island's national interests. Under intense international pressure after its lethal seizure of the Turkish MAVI MARMARA ship in May, Israel eased its blockade on Gaza. Israel says it has the right to use "all necessary means" to bar ships from reaching Gaza.

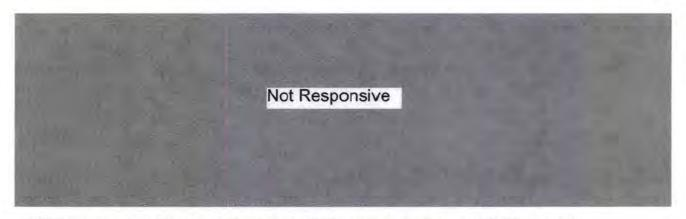
Source Document: Reuters, 21Aug 10, (U) Lebanon Ship will not Head for Gaza on Sunday: Organizers



Page 3

USCG Intelligence Highlights

16 July 2010



(U) Venezuela: Chavez Threatens to Break Relations with Colombia

PIR 3.0: High Interest Persons, Groups or Activities - Geo-Strategic Developments (U)

(U) Venezuelan President Hugo Chavez announced on 16 July that he could break relations with Colombia, immediately, after the recent accusations arriving from the government of Colombia about the alleged presence of the Revolutionary Armed Forces of Colombia and National Liberation Army guerrilla leaders in Venezuelan territory. "If they continue with their lunacy I will break relations with Colombia and that would make it harder to reestablish relations with the new government" Chavez stated. Speaking directly of President Uribe, Chavez stated "I make a call to Colombian intelligence. He is a mob leader, full of hate. We are on alert and we will not let that hateful president to fault Venezuelan sovereignty."

Source Document: Caracas el Universal Online, 16 Jul 10

(U) Israel: Gaza Flotilla Organizer Indicates More Convoys to Gaza Land

PIR 3.0: High Interest Persons, Groups or Activities - Geo-Strategic Developments (U)

(U) The Turkish activist organization the Humanitarian Relief Foundation (IHH) that organized the flotilla of aid ships bound for Gaza in May 2010 announced on 16 July, that the group will continue efforts to bring supplies to Gaza, not only by sea, but "land convoys will head for Gaza" as well. IHH leader Bulent Yildirim, speaking at an Istanbul conference attended by Muslim activists and litigators, said that "more flotillas will head to Gaza in the coming months, and additional convoys by land. This, together with many more surprises that we will reveal soon." Following the deadly raid on the Turkish ship MAVI MARMARA, Israel decided to ease the conditions off a three-year blockade on Gaza. Israel imposed the siege in 2007 after Hamas took control over the Gaza Strip. Though some restrictions have been lifted, Israel decided to maintain the naval blockade on the territory.

Source Document: Beirut al-Manar TV Online, 17 Jul 10




Page 3

SECRET//NOFORN UNCLASSIFIED INTELLIGENCE COORDINATION CENTER

23 September 2011

(U) The US Coast Guard Intelligence Highlights informs the Commandant and his staff of global events, activities, and issues. To create it, the Commandant's Intel Plot screens recent Coast Guard, other agency, and open source reports and analysis against the Commandant's Priority Intelligence Requirements (PIRs). Additionally, Coast Guard intelligence components use this feed to develop products, review other agency dissemination, and initiate requests for information. Analysis and conclusions in this product do not necessarily reflect official positions of the Coast Guard or the Department of Homeland Security. Questions concerning the content should be addressed to the appropriate supporting intelligence staff.



(U) Recent Turkish/Israeli tension stems back to an Israeli Special Forces raid on Gaza Freedom Flotilla participant M/V MAVI MARMARA, the lead vessel in a group six. The ship was part of the Turkish Non-Governmental Organization Humanitarian Aid Foundation (IHH) flotilla attempting to reach Gaza and allegedly deliver humanitarian supplies. The issue gained momentum again in 2011 when a leaked copy of a United Nations (UN) report on the assault was published in open press. A UN panel determined the raid was "excessive and unreasonable" but legal and stated Israeli commandos faced "organized and violent resistance from a group of

DERIVED FROM: Multiple Sources
DECLAS ON: 25X1-Human

SECRET/INDFORN UNCLASSIFIED




USCE Intelligence Highlights

23 September 2011

passengers." After Israel failed to comply with Turkish demands of apologizing for the incident, Turkey imposed sanctions on Israel and is now preparing to deploy three warships to the Eastern Mediterranean to defend ships carrying humanitarian aid to Gaza.

(U) The Turkish Navy's most capable surface vessels include eight OLIVER PERRY-class frigates, four BARBAROS-class frigates, and six D'ESTIENNE D'ORVES-class corvettes. This complement of vessels combines for a respectable anti-surface, anti-air, and anti-submarine warfare force.




Page 2





USCG Intelligence Highlights

14 June 2010



(U) (C) Israel: Taking Charge of Post-Crisis Environment

PIR 10.4: Piracy and Maritime Crime - Coastal State Response (U)

(u) (e) On 07 June, Israeli Defense Force (IDF) Chief of the General Staff Ashkenazi ordered a formal inquiry into the naval raid on the M/V MAVI MARMARA. IDF's probe seeks to derive tactical/operational conclusions from the raid. On 09 June, Israeli Prime Minister Netanyahu will convene a separate commission to investigate the incident. According to Israeli press, at least one American will be included on the commission. Netanyahu's probe will address circumstances of the flotilla raid, legality of Israel's naval and land blockade of the Gaza Strip, and whether the Navy used proportionate force. Notably, the Iranian Red Crescent Society announced two Iranian aid ships will set sail for Gaza by 11 June. Israel responded that it would not permit an Iranian ship to dock in Gaza.

(b)(1) [1.4 (c)]

which seek to break the blockade of Gaza.

Source Document: Secretary of Defense/Chairman, Joint Chiefs of Staff, Intelligence Update, 09 Jun 10
(U) [67] Israel: Taking Charge of Post-Crisis Environment

IDF will continue interdictions of vessels

UNCLASSIFIED

SECRET/NOTUKN

Not responsive

Not responsive

(U) MIDDLE EAST

(U) Israel: "Free Gaza" Flotilia to Provoke Navy 11

Source: (U) Intelligence community product, no source data provided.

Summary: (6/MF) On 25 May, a flotilla of civilian ships will attempt to break the Israeli "blockade" and deliver humanitarian supplies to the Gaza Strip. The Turkish non-governmental organization Humanitarian Aid Foundation is leading the effort. Nine ships carrying approximately 600 passengers and 5,000 tons of supplies are en route. On 11 May, the Israeli Deputy National Security Advisor confirmed the Israeli Naval Force (INF) will intercept the flotilla and direct them to Ashdod port, Israel, "as gently as possible." Several journalists are to travel with the flotilla, as well as citizens from over 24 nations, including France, the United Kingdom and Russia. Egyptian officials are reportedly concerned the flotilla will reroute to Egypt in order to avoid the INF.

5

SECRETANOFORIN

UNCLASSIFIED

UNCLASSIFIED

SECRETINOTURN

(b)(1) [1.4 (c), (d)]

Source Document: (U) US Central Command, Joint Intelligence Operations Center, Daily Intelligence Update, 19 May 10; POC: Mr. S. Martin, ICC Intel Plot, (202) 372-2811, martiner@usog.smit.mil

Not responsive

Not responsive

(U) The Intelligence Coordination Center produced this Intel Feed for the Commandant and senior service executives. Analysis and conclusions in this product do not necessarily reflect official positions of the Coast Guard, Department of Homeland Security, the Intelligence Community or the U.S. Government. Questions regarding this product may be addressed to the ICC Commandant's Intelligence Plot (202) 372-2842.

Sources:


Not responsive

SECRETINOFURN


UNCLASSIFIED

USCC Intolligence Mighlightet:

25 January 2011



(U) Malaysia: Counter-Piracy



(U) (C//NF) Israel: Inquiry Clears Government, Navy in Gaza Raid

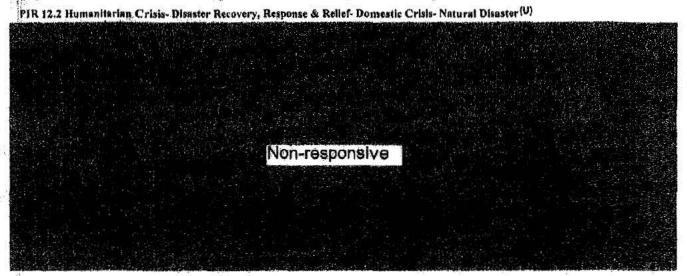
PIR 3.2: High Interest Persons, Groups or Activities - LE Concerns - Organized smuggling, crime, activities, or lack of effective maritime governance (U)

(U) (C/AIF) According to the press, an Israeli inquiry cleared the Israeli government and Navy of wrongdoing in the 31 May 2010 seizure of the Turkey-flagged M/V MAVI MARMARA, which resulted in nine deaths. In its 245-page report, the Turkel Commission, an Israeli advisory committee, stated the passengers were at fault for the violence.

The Defense Intelligence Agency comments the commission's findings will probably strain Tel Aviv and Ankara rapprochement talks. Turkey is publicly denouncing the findings, while Ankara continues to demand an Israeli apology for the raid and provide compensation for the victims.

Source Document: Chief of Naval Operations, Morning Intelligence Summary. 24 Jan 11

(U) Haiti: Cholera Fatality Rate Gradually Declining



Page 3

SECRETIAN PORN

Parker, Frank

From:

Parker, Frank

Sent:

Tuesday, May 24, 2011 1:31 PM

To:

D13DPW/DPeloquin; D14DPW/BHofferber; D17DPW/JBoyer; D1DPW/JMauro; D5DPW/BDunn; D7DPW/APowell; D8DPW/TWendt; D9DPW/KDunn;

Walters, John; Baca, Michael

Cc:

D11DPWa/MVanHouten; D13DPWa/JMoriarty; D17DPWa/DSeris; D7DPWmi/JEmbres; D8DPWa/SHadley; Christensen, Eric CAPT; Cook, Pauline F CAPT; Sollosi, Mike; Tlapa, Gregory CDR; Connors, Timothy CDR; Navarro, Randall CDR;

Radice, James

Subject:

Special Notice for Local Notices to Mariners (LNM)/NAVCEN Website

Attachments:

GazaNoticeFinal.docx

Importance:

High

Districts:

The attached Special Notice is being issued in response to a request by the National Security Staff. The notice has been cleared through the State Department and CG Legal. Please publish the Special Notice in your next LNM.

NAVCEN:

Please add the notice or a link to the NAVCEN website.

Frank Parker

Commandant (CG-5531)
Office of Navigation Systems

COMMANDANT (CG-5531)

US COAST GUARD

2100 2ND STREET SW STOP 7580

WASHINGTON DC 20593-7580

E-mail: frank.parker@uscg.mil

SIPRNET: parker.franklin.l@uscg.smil.mil

Tel: (202) 372-1551 Fax: (202) 372-1992

Gaza Maritime Area

All U.S. vessels and mariners are advised that Israel is currently enforcing a blockade in the "Gaza Maritime Area." The area is closed to all maritime traffic and the blockade is being enforced by the Israeli Navy. The Gaza Maritime Area is enclosed by the following coordinates:

31°35.71'N, 34°29.46'E 31°46.80'N, 34°10.01'E 31°19.39'N, 34°13.11'E 31°33.73'N, 33°56.68'E

U.S. vessels and mariners intending to enter the area are likely to face enforcement action by the Israeli Navy. The Department of State has also advised against travel by U.S. citizens to Gaza by any means, including by sea. Previous attempts to enter Gaza by sea have resulted in violent incidents and the detention and deportation those involved.

U.S. mariners are also reminded that procedures exist for the delivery of humanitarian cargo to Gaza via the Israeli port of Ashdod or the Egyptian port of El-Arish, where cargo can be screened.

Parker, Frank

From:

Parker, Frank

Sent:

Tuesday, May 24, 2011 1:38 PM

To:

Peter Doherty

Cc:

Connors, Timothy CDR; Christensen, Eric CAPT; Goodson James C NGA-PVW USA CIV;

Sollosi, Mike

Subject:

NAVAREA/HYDROLANT/HYDROPAC Warning

Attachments:

GazaNoticeFinal.docx

Peter:

The attached notice is being issued in response to a request by the National Security Staff. The notice has been cleared through the State Department and Coast Guard legal. Please publish the notice as a NAVAREA/HYDROLANT/HYDROPAC warning. I brought up the use of the State Dept and the issuance of Special Warnings, but the process was already beyond that stage.

Frank Parker
Commandant (CG-5531)
Office of Navigation Systems

COMMANDANT (CG-5531)
US COAST GUARD
2100 2ND STREET SW STOP 7580
WASHINGTON DC 20593-7580
E-mail: frank.parker@uscg.mil

SIPRNET: parker.franklin.l@uscg.smil.mil

Tel: (202) 372-1551 Fax: (202) 372-1992

Gaza Maritime Area

All U.S. vessels and mariners are advised that Israel is currently enforcing a blockade in the "Gaza Maritime Area." The area is closed to all maritime traffic and the blockade is being enforced by the Israeli Navy. The Gaza Maritime Area is enclosed by the following coordinates:

31°35.71'N, 34°29.46'E 31°46.80'N, 34°10.01'E 31°19.39'N, 34°13.11'E 31°33.73'N, 33°56.68'E

U.S. vessels and mariners intending to enter the area are likely to face enforcement action by the Israeli Navy. The Department of State has also advised against travel by U.S. citizens to Gaza by any means, including by sea. Previous attempts to enter Gaza by sea have resulted in violent incidents and the detention and deportation those involved.

U.S. mariners are also reminded that procedures exist for the delivery of humanitarian cargo to Gaza via the Israeli port of Ashdod or the Egyptian port of El-Arish, where cargo can be screened.



U.S. Department of Homeland Security

United States Coast Guard

LOCAL NOTICE TO MARINERS

District 8 GULF

Week: 21/11

8TH DISTRICT LOCAL NOTICE TO MARINERS
GULF OF MEXICO
Econfina River, FL to the Rio Grande, TX
LIGHT LIST VOLUME IV
NOTICE NUMBER 21/11
May 25, 2011

References: COMDTPUB P16502.4, Vol. IV, 2011 Edition and Coast Pilot V.

COAST GUARD DISTRICT 8, WATERWAYS, (504) 671-2327, 7:00 a.m. until 3:30 p.m. (CST)

NIS WATCHSTANDER PHONE (703) 313-5900 24-HOURS A DAY

INTERNET ADDRESS HTTP://www.navcen.uscg.gov

2011 SPECIAL NOTICE TO MARINERS http://www.navcen.uscg.gov/?pageName=InmDistrict®ion=8&ext=g GULF OF MEXICO LNM VIA INTERNET http://www.navcen.uscg.gov/?pageName=InmDistrict®ion=8&ext=g

BROADCAST NOTICE TO MARINERS COVERED IN THIS EDITION

THROUGH

ORIGINATING UNIT
CCGD8
CCGD8 (OB)

CCGD8 (DPB)
SECTOR MOBILE (MO)
SECTOR NEW ORLEANS (NO)

SECTOR HOUSTON-GALVESTON (GA) SECTOR CORPUS CHRISTI (CC) BEGINNING BNMS BNM 0072-11 (D8) BNM 0073-11 (OB)

BNM 0507-11 (DPB) BNM 0452-11 (MO) BNM 0711-11 (NO)

BNM 0711-11 (NO) BNM 0500-11 (GA) BNM 0274-11 (CC) ENDING BNMS

BNM 0075-11 (D8) BNM 0075-11 (OB) BNM 0507-11 (DPB) BNM 0477-11 (MO)

BNM 0742-11 (NO) BNM 0516-11 (GA) BNM 0296-11 (CC)

ABBREVIATIONS

A through H

ACOE - Army Corps of Engineers

ADRIFT - Buoy Adrift

AICW - Atlantic Intracoastal Waterway

AI - Alternating B - Buoy

BKW - Breakwater

bl - Blast

BNM - Broadcast Notice to Mariner

bu - Blue C - Canadian CHAN - Channel

CGD - Coast Guard District C/O - Cut Off

CONT - Contour
CRK - Creek
CONST - Construction
DBN/Dbn - Daybeacon
DBD/DAYBD - Dayboard
DEFAC - Defaced
DEST - Destroyed
DISCON - Discontinued

ec - eclipse EST - Established Aid

DMGD/DAMGD - Damaged

ev - every EVAL - Evaluation EXT - Extinguished

F - Fixed fl - flash

I through O

I - Interrupted

ICW - Intracoastal Waterway IMCH - Improper Characteristic

INL - Inlet

INOP - Not Operating INT - Intensity

ISL - Islet

Iso - Isophase kHz - Kilohertz

LAT - Latitude LB - Lighted Buoy

LBB - Lighted Bell Buoy LHB - Lighted Horn Buoy LGB - Lighted Gong Buoy

LONG - Longitude

LNM - Local Notice to Mariners

LT - Light

LT CONT - Light Continuous

LTR - Letter

LWB - Lighted Whistle Buoy LWP - Left Watching Properly

MHz - Megahertz MISS/MSNG - Missing Mo - Morse Code MSLD - Misleading N/C - Not Charted

NGA - National Geospatial-Intelligence Agency

NO/NUM - Number

NOS - National Ocean Service

P through Z

PRIV - Private Aid

Q - Quick

R - Red

RACON - Radar Transponder Beacon

Ra ref - Radar reflector RBN - Radio Beacon REBUILT - Aid Rebuilt

RECOVERED - Aid Recovered RED - Red Buoy

REFL - Reflective RRL - Range Rear Light RELIGHTED - Aid Relit RELOC - Relocated

RESET ON STATION - Aid Reset on Station

RFL - Range Front Light

RIV - River s - seconds SEC - Section SHL - Shoaling

SHL - Shoaling si - silent SIG - Signal SND - Sound

SPM - Single Point Mooring Buoy

SS - Sound Signal STA - Station STRUCT - Structure St M - Statute Mile

TEMP - Temporary Aid Change

TMK - Topmark

FI - Flashing G - Green

HAZ - Hazard to Navigation

HBR - Harbor

HOR - Horizontal Clearance

HT - Height

NW - Notice Writer **OBSCU - Obscured OBST** - Obstruction **OBSTR** - Obstruction

Oc - Occulting

ODAS - Anchored Oceanographic Data Buoy

TRLB - Temporarily Replaced by Lighted Buoy TRLT - Temporarily Replaced by Light

TRUB - Temporarily Replaced by Unlighted Buoy

W - White Y - Yellow

Additional Abbreviations Specific to this LNM Edition:

AHOP Above Head of Passes **BHOP** Below Head of Passes HSC Houston Ship Channel MRGO Mississippi River - Gulf Outlet **HWY** Highway Inner Harbor Navigation Canal IHNC

Fishing Vessel F/V

SECTION I - SPECIAL NOTICES

This section contains information of special concern to the Mariner.

Coast Pilot 5 - New Edition

PUBLICATION - National Ocean Atmospheric Administration (NOAA) - U.S. Coast Pilot 5, Gulf of Mexico, Puerto Rico, and Virgin Islands, 39th Edition, is ready for issue and may be obtained from:

Federal Aviation Administration Aero Nav Products Printing & Distribution Group, Distribution Team 10201 Good Luck Road Glenn Dale, MD 20769-9700 and authorized NOAA chart agents. Price \$30.00. The 2011 Edition cancels the preceding 2010 Edition.

All corrections to the previous edition issued in Notices to Mariners are incorporated in this edition.

Mariners are encouraged to use the convenient RECORD OF CHANGES form on Page V of this book. All Coast Pilot changes published in the U.S. Coast Guard Local Notice to Mariners, National Geospatial-Intelligence Agency Notice to Mariners, and on the internet at http://nauticalcharts.noaa.gov/nsd/cpdownload.htm are serially numbered (i.e., Change No. 1, Change No. 2, etc.) to assist you in tracking the changes.

LNM: NOAA

DEPARTMENT OF HOMELAND SECURITY SUSPICIOUS ACTIVITY

The Department of Homeland Security (DHS) encourages the maritime public to report information concerning suspicious activity to their local Federal Bureau of Investigation Joint Terrorism Task Force (JTTF) Office, www.fbi.gov/contact/fo/fo.htm, or to other appropriate authorities. Individuals can contact the DHS Watch and Warning Unit, at (202) 323-3205, or toll free at 1-888-585-9078, or by E-Mail to nipc.watch@fbi.gov. The U.S. Coast Guard reminds the maritime industry that they may also report information concerning suspicious activity to the National Response Center (NRC), at 1-800-424-8802.

LNM: DPW

GAZA MARITIME AREA

All U.S. vessels and mariners are advised that Israel is currently enforcing a blockade in the "Gaza Maritime Area." The area is closed to all maritime traffic and the blockade is being enforced by the Israeli Navy. The Gaza Maritime Area is enclosed by the following coordinates:

31°35.71′N, 34°29.46′E 31°46.80'N, 34°10.01'E 31°19.39′N, 34°13.11′E 31°33.73′N, 33°56.68′E

- U.S. vessels and mariners intending to enter the area are likely to face enforcement action by the Israeli Navy. The Department of State has also advised against travel by U.S. citizens to Gaza by any means, including by sea. Previous attempts to enter Gaza by sea have resulted in violent incidents and the detention and deportation of those involved.
- U.S. mariners are also reminded that procedures exist for the delivery of humanitarian cargo to Gaza via the Israeli port of Ashdod or the Egyptian port of El-Arish, where cargo can be screened.